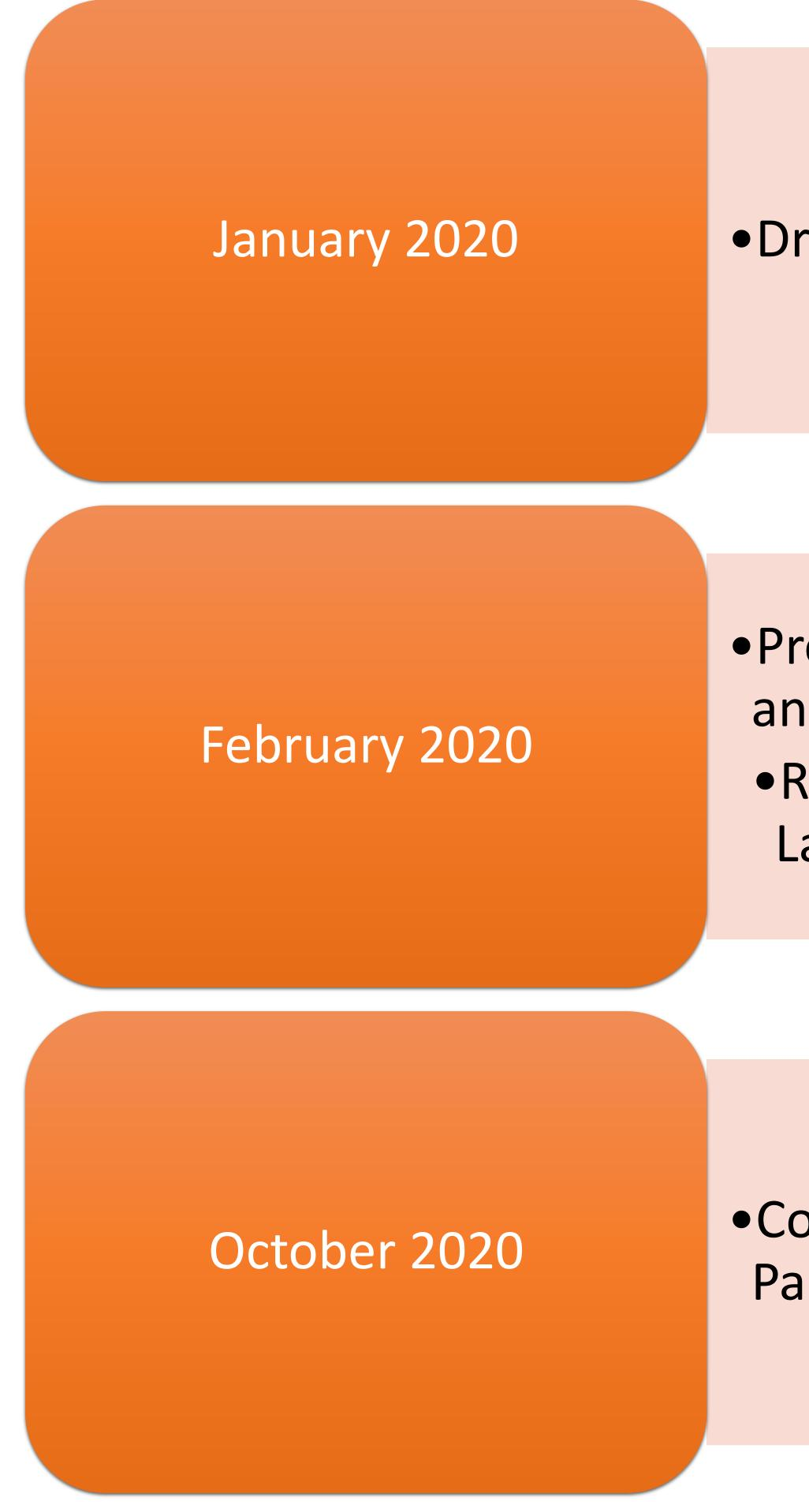




Sugarloaf Neighborhood Traffic Action Plan Update

January 26, 2021

Bethany Lopez Senior Engineer Background



• Draft Sugarloaf Traffic Action Plan completed

Presented Traffic Action Plan at Sustainability and Infrastructure Commission
Received feedback to coordinate with Laurelwood Neighborhood


 Completed signing and striping work along Parkwood and De Anza



Sugarloaf Neighborhood TAP

Priority items:

- 1. Speeding on De Anza
- Cut-through on De Anza
 Speeding near the De Anza/Parkwood
- 3. Speeding near the De intersection
- 4. Pedestrian safety crossing De Anza at Parkwood
- 5. Pedestrian safety crossing Parkwood
- 6. Sight distance at driveways
- 7. Bike safety on De Anza
- 8. Southbound Parkwood intersection visibility at De Anza
- 9. Speeding on Parkwood south of De Anza



TAP Item Nos. 5 & 8





- \bullet
- warning sign

Concern about limited visibility of De Anza/ Parkwood intersection Installed STOP AHEAD legend and




TAP Item No. 9 - Parkwood Striping



Upcoming Work

- Install RRFB for De Anza crosswalk at Parkwood Drive (RRFB = flashing light activated by pedestrian These were installed early Feb 2021)
- Install curb extensions with striping and delineators
- Work with Laurelwood Neighborhood to develop their

TAP (This is related to the question of placing speed cushions on De Anza to reduce speed)





You can reach me at:

Thank you for your time.

blopez@cityofsanmateo.org (650) 522-7313

www.cityofsanmateo.org/publicworks

Stewards of your infrastructure

330 W. 20th Avenue San Mateo, CA 94403 650-522-7300



